# Storm Water & Drainage Projects 2011 Program Update







Calf Run

**Montgomery Woods** 

**Owls Nest** 

New Castle County Department of Special Services

# County Storm Water & Drainage Programs

- Waterway maintenance
- > NPDES MS4 permit
- Storm water basin renovations
- Storm water mitigation projects
- > Little Mill Creek

### **Waterway Maintenance**

County Code makes NCC responsible for keeping non-tidal waterways open and free flowing

> 1,542 work orders/yr



#### **NPDES MS4 Permit**

- 2001 federal consent decree w/ NCC and DelDOT incorporates 2001 permit; subject to regular compliance audits
- NCC co-permittee w/ DelDOT, municipalities
- Land Use responsible for pre and during construction activities, including State Sediment and Storm water program
- Special Services responsible for watershed studies, permit compliance and postconstruction inspection and rehabilitation

# NPDES MS4 Permit Major Accomplishments

- Inventory & inspection of all storm water facilities (over 1,500)
- Notification & enforcement program
- Dry and wet weather screening of outfalls
- Hazardous spill prevention/response plan
- Illicit discharge program
- Improved Fats, Oils & Grease program (FOG)
- > Public outreach/education

### NPDES MS4 Permit New Permit Requirements

- Expect to obtain new permit in 2011
- New responsibilities and additional costs expected with new permit
- Will have to prioritize watersheds and complete water quality improvement plans for 2 watersheds
- Must perform improvements per the plans, including BMP retrofits, structural repairs, additional BMPs and stream segment improvement

#### **Storm Water Basin Renovations**

- Repaired 116 of 170 facilities in need of repair
  - 43 of remaining 54 in pipeline
  - 11 of 54 on hold due to title or permit issues
- > \$8.9M in State funds
- > \$600,000/year NCC funds
- > Amnesty Program implemented
  - 235 communities participating
  - Community maintenance
  - County major repairs
- Results: less flooding in subdivision streets & yards




### Mansion Park SWM Pond Rehabilitation





### **Rockwood Woods SWM Pond Rehabilitation**





### **Terraces on Iron Hill SWM Pond Rehabilitation**



6093.PS Noo Design-Dulid



### York Farms SWM Pond Rehabilitation



### **Storm Water Mitigation Project**

- Authorized by Ordinance No. 04-176 on January 11, 2005
- Re-appropriated \$17M in authorized capital funds for "drainage and flood abatement capital improvement projects"
- > 29 designated projects/locations
- \$1.9M in federal funds later added to project for Glenville, resulting in project total of \$18.99M

# Storm Water Mitigation Project Project Types

- Large-scale emergency debris removal from streams
- Engineering studies
- Buyouts of chronically-flooded homes
- Storm water management facilities
- Streambank stabilization
- Drainage improvement projects
- > Glenville

# Storm Water Mitigation Project Large-Scale Debris Removal

- Involved the participation of 10 local contractors
- > 225 loads of debris/trash hauled
- > 4,377 field labor hours
- > 16,075 linear feet of stream cleaned
  - 11,600 ft Red Clay (out of approx. 21,000 ft)
  - 3,225 ft Mill Creek
  - 1,250 ft Hyde Run

### Storm Water Mitigation Project Engineering Studies

- White Clay Creek
- > Hyde Run
  - Including sub-watershed study for Westminster community
- > Calf Run
- Back Creek
- Caravel Farms
- Duross Heights
- Red Clay Creek
- Millcreek (Hickory Hills, Southwood, Piersons Ridge)

# Storm Water Mitigation Project Buyouts


#### **CRITERIA**

- > Vacant
- Severe structural damage
- Historic flooding & future flood potential
- Health and/or safety threat
- Consistent with regional improvement

#### **RESULTS**

- Bought out 22 of 29 requested
- Obtained FEMA grants for 9

# Storm Water Mitigation Project Buyouts



# Storm Water Mitigation Project Buyouts



905 Kiamensi Road



Water line 80" above finished floor

6093.PS NCC Design-Build

## Storm Water Mitigation Project Buyouts

157 West Rutherford Dr. Water-damaged wall



# Storm Water Mitigation Project Buyouts

3418 Faulkland Road Floor and wall framing damage







Glendale II Flooding in September 2004

Glendale II

New detention basin





Old Hobson Farm Fall 2004

Old Hobson Farm


New embankment & spillway

- Emily Bissell Hospital
  - Regional basin: built on 6 acres and has 5.8 million gallon capacity
  - Reduced peak during 100-yr event by 50%
  - No downstream flooding complaints since construction in 2007



#### Delcastle

- Expansion of existing basin by 1.1 MG
- •100-year peak reduced by 50% in Hyde Run tributary
- No downstream flooding complaints since completion



Original Delcastle basin



**Expanded Delcastle basin** 

## Storm Water Mitigation Project Streambank Stabilizations

### Calf Run, 2300 block of Sherman Avenue, Bank Stabilization









**Before** 

## Storm Water Mitigation Project Streambank Stabilization Projects

Calf Run, 1000 Block of Woodland Ave., Channel Stabilization





Before After

## Storm Water Mitigation Project Streambank Stabilization Projects

#### Penn Drew Manor





Before After

### Storm Water Mitigation Project Drainage Improvement

(off Montgomery Woods Drive)





Before After

### Storm Water Mitigation Project Drainage Improvement



**East Cardiff Court** 



### Storm Water Mitigation Project Drainage Improvement

- Still to be completed
  - Laurel Glen
  - Duncan Woods
  - Coventry/Talbot Drive
  - Marshallton/Rosemont Drive

### Storm Water Mitigation Project Glenville

- NCC and DelDOT contributed \$15M each to buyout & demolish 174 homes
- DelDOT performed work
- NCC and DelDOT received \$1.9M in FEMA grants, which was added to Storm Water Mitigation project, making project total \$18.9M

# Storm Water Mitigation Project Financial Summary

Allocated Funds	\$18,999,161.00
Expenditures	\$14,770,865.08
Remaining Funds	\$4,228,295.92
Minimum funds necessary to complete projects	\$3,251,579.11

### Little Mill Creek Phase I

- Completed in 2008
- Funded by NCC (\$911,000), District and Corps
- Corps managed construction
- Kirkwood Hwy aqueduct south to Wilsmere rail yard

### Little Mill Creek Phase II

- Managed by Corps
- Construction to begin 2012
- > Cost share

NCC: \$483,000

District: \$550,000

Corps: \$2.7M

- Maryland Ave. aqueduct south to Amtrak railroad culvert
- NCC responsible for easements

#### **Path Forward**

- Major projects
  - Requirements per NPDES MS4 permit/ consent decree
  - Channel clearing required per County Code
- Supplemental projects
  - Department will provide Council with list of possible projects for funding remaining upon completion of Storm Water Mitigation Project
  - Partner with NCCD or Corps when possible to take advantage of cost shares
  - Comply with Article 7, Chapter 12 of the County Code

#### **Path Forward**

- Qualification Criteria: County Code
  - Protect persons and buildings from serious harm from up to 100-yr storms
  - Protect dwellings from structural damage due to flowing water
  - Eliminate public health hazard certified by State Public Health Officer, if other methods not available to address
  - Inundation of yards, periodic basement flooding, & lot ponding not NCC responsibility

#### **Path Forward**

- > Approval Procedure: County Code
  - Study to map floodplain and delineate wetlands
  - Develop typical cross section of improvements
  - Public Hearing with relevant property owners
  - Informal meeting with County Council to reach consensus on whether to undertake project